



# Updated: 3:30 PM CT Monday, January 18, 2021

As always, please do not hesitate to reach out to us with any forecast questions via the chat option on the Weather Porthole or our on call number, (317)-560-8122 press 1 for forecast questions.





**Visibility Report** 

# Monday, January 18, 2021

# HOURLY VISIBILITY BREAKDOWN (in miles)

Time	01-18- 2021 Mon 1pm	01-18- 2021 Mon 2pm	01-18- 2021 Mon 3pm		01-18- 2021 Mon 5pm	01-18- 2021 Mon 6pm	01-18- 2021 Mon 7pm	01-18- 2021 Mon 8pm		01-18- 2021 Mon 10pm	01-18- 2021 Mon 11pm	2021	01-19- 2021 Tue 1am		01-19- 2021 Tue 3am	01-19- 2021 Tue 4am	01-19- 2021 Tue 5am	01-19- 2021 Tue 6am	01-19- 2021 Tue 7am	01-19- 2021 Tue 8am	01-19- 2021 Tue 9am	01-19- 2021 Tue 10am	01-19- 2021 Tue 11am	01-19- 2021 Tue 12pm	01-19- 2021 Tue 1pm	01-19- 2021 Tue 2pm	01-19- 2021 Tue 3pm	01-19- 2021 Tue 4pm	01-19- 2021 Tue 5pm	01-19- 2021 Tue 6pm	01-19- 2021 Tue 7pm	01-19- 2021 Tue 8pm	01-19- 2021 Tue 9pm	01-19- 2021 Tue 10pm	01-19- 2021 Tue 11pm	01-20- 2021 Wed 12am
Houston Pilots A - 1 & 2 Bravo	10.00	10.00	10.00	10.00	10.00	10.00	10.00	10.00	10.00	10.00	10.00	10.00	10.00	10.00	10.00	10.00	8.28	8.03	9.03	9.03	9.03	9.03	9.03	9.03	9.03	9.03	9.03	8.99	9.03	9.03	8.03	8.00	8.03	8.03	8.03	8.03
Houston Pilots B - 11/12	10.00	10.00	10.00	10.00	10.00	10.00	10.00	10.00	10.00	10.00	10.00	10.00	10.00	10.00	10.00	10.00	8.03	8.03	8.00	9.03	9.03	9.03	9.03	9.03	9.03	9.03	9.03	8.99	9.03	9.03	8.03	8.00	8.03	8.03	7.36	7.36
Houston Pilots C - 25/26	10.00	10.00	10.00	10.00	10.00	10.00	10.00	10.00	10.00	10.00	10.00	10.00	10.00	10.00	10.00	10.00	8.03	8.03	8.00	9.03	9.03	9.03	9.03	9.03	9.03	9.03	9.03	8.99	9.03	9.03	8.03	8.00	8.03	8.03	7.00	7.00
Houston Pilots D - 37/38	10.00	10.00	10.00	10.00	10.00	10.00	10.00	10.00	10.00	10.00	10.00	10.00	10.00	10.00	10.00	10.00	8.03	8.03	8.00	9.03	9.03	9.03	9.03	9.03	9.03	9.03	9.03	8.99	9.03	9.03	8.03	8.00	8.03	7.58	5.55	5.55
Houston Pilots E - 51/52	10.00	10.00	10.00	10.00	10.00	10.00	10.00	10.00	10.00	10.00	10.00	10.00	10.00	10.00	10.00	10.00	8.03	8.47	8.48	9.03	9.03	9.03	9.03	10.00	10.00	10.00	10.00	10.00	10.00	9.03	8.99	8.00	8.03	7.00	5.01	5.01
Houston Pilots F - 63/64	10.00	10.00	10.00	10.00	10.00	10.00	10.00	10.00	10.00	10.00	10.00	10.00	10.00	10.00	10.00	10.00	8.03	8.99	9.03	9.03	9.03	9.03	10.00	10.00	10.00	10.00	10.00	10.00	10.00	9.03	8.99	8.00	8.03	7.00	5.01	5.01
Houston Pilots G - 75/76	10.00	10.00	10.00	10.00	10.00	10.00	10.00	10.00	10.00	10.00	10.00	10.00	10.00	10.00	10.00	10.00	8.54	8.99	9.03	9.03	9.03	9.03	10.00	10.00	10.00	10.00	10.00	10.00	10.00	9.03	8.99	8.55	8.03	7.00	5.01	5.01
Houston Pilots H - Morgans Point	10.00	10.00	10.00	10.00	10.00	10.00	10.00	10.00	10.00	10.00	10.00	10.00	10.00	10.00	10.00	10.00	9.49	9.49	9.50	8.53	9.03	10.00	10.00	10.00	10.00	10.00	10.00	10.00	10.00	10.00	9.49	9.50	8.46	7.53	6.87	5.97
Houston Pilots I - Exxon 3	10.00	10.00	10.00	10.00	10.00	10.00	10.00	10.00	10.00	10.00	10.00	10.00	10.00	10.00	10.00	10.00	10.00	10.00	10.00	7.92	9.03	10.00	10.00	10.00	10.00	10.00	10.00	10.00	10.00	10.00	10.00	10.00	10.00	6.92	6.92	4.93
Houston Pilots J - Lynchburg Ferries	10.00	10.00	10.00	10.00	10.00	10.00	10.00	10.00	10.00	10.00	10.00	10.00	10.00	10.00	10.00	10.00	9.81	9.81	9.80	8.21	9.03	10.00	10.00	10.00	10.00	10.00	10.00	10.00	10.00	10.00	9.81	9.80	9.81	7.21	7.21	5.75
Houston Pilots K - Shell Crude	10.00	10.00	10.00	10.00	10.00	10.00	10.00	10.00	10.00	10.00	10.00	10.00	10.00	10.00	10.00	10.00	10.00	10.00	10.00	7.92	9.03	10.00	10.00	10.00	10.00	10.00	10.00	10.00	10.00	10.00	10.00	10.00	10.00	6.92	6.92	4.93
Houston Pilots L - Greens Bayou	10.00	10.00	10.00	10.00	10.00	10.00	10.00	10.00	10.00	10.00	10.00	10.00	10.00	10.00	10.00	10.00	10.00	10.00	10.00	7.92	9.03	10.00	10.00	10.00	10.00	10.00	10.00	10.00	10.00	10.00	10.00	10.00	10.00	6.92	6.92	4.93
Houston Pilots M - Kinder 1	10.00	10.00	10.00	10.00	10.00	10.00	10.00	10.00	10.00	10.00	10.00	10.00	10.00	10.00	10.00	10.00	10.00	10.00	10.00	9.03	9.03	10.00	10.00	10.00	10.00	10.00	10.00	10.00	10.00	10.00	10.00	10.00	10.00	7.95	6.92	4.93
Houston Pilots N - 610 Bridge	10.00	10.00	10.00	10.00	10.00	10.00	10.00	10.00	10.00	10.00	10.00	10.00	10.00	10.00	10.00	10.00	10.00	10.00	10.00	9.03	9.08	10.00	10.00	10.00	10.00	10.00	10.00	10.00	10.00	10.00	10.00	10.00	10.00	7.95	6.92	4.93





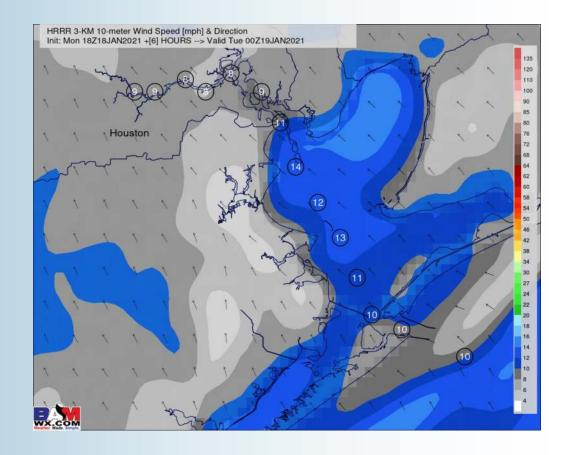
**Short-Term Forecast Discussion** 

Sustained Winds (6 PM CT)

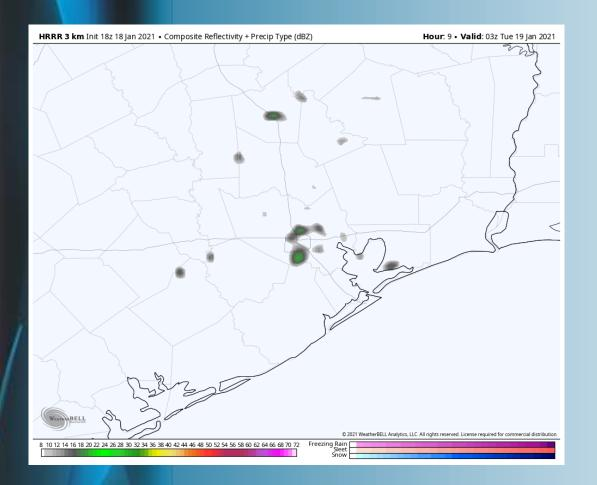
Today has a isolated light shower for all stations around 6PM-12AM Tues

Sustained winds 10-15 MPH for all stations. 8-10 PM winds north of Morgan's Point will drop to 8-13 MPH. Wind gusts will be 15-25 MPH for the rest of the day.

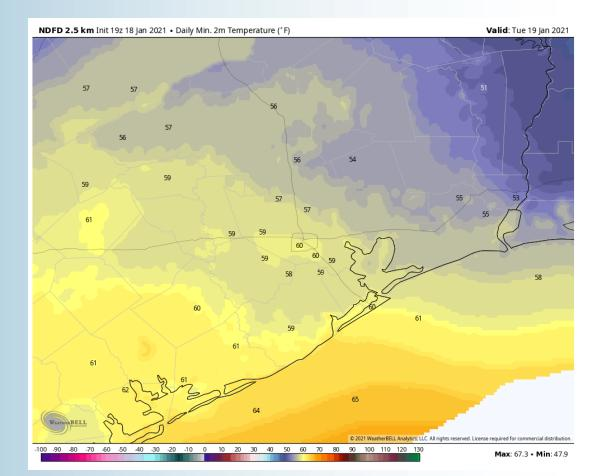
- Lows for tonight will be in the upper 50s/lower 60s.
  - Fog is not expected for today.



#### Simulated Radar Snapshot (10 PM CT)



#### Low Temperatures Tonight

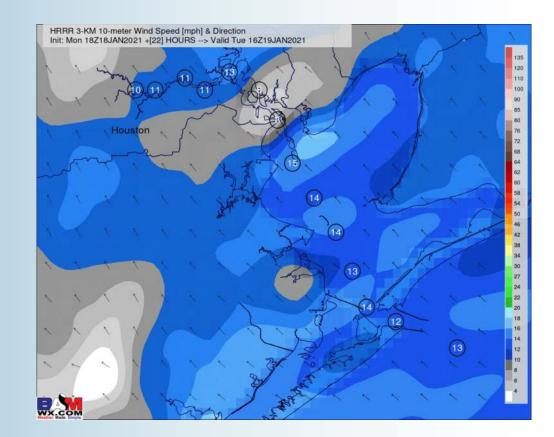




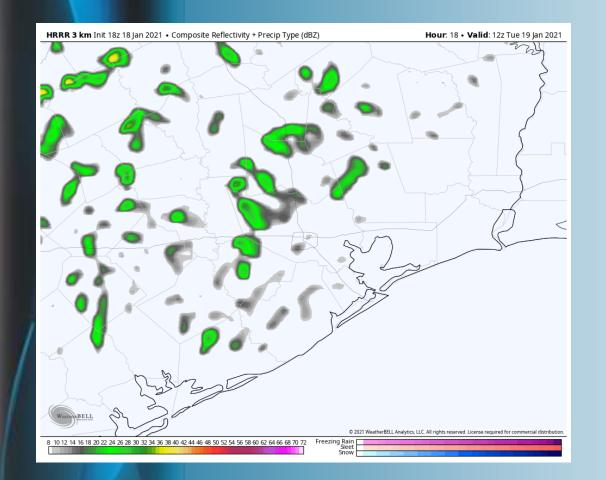
#### **Short-Term Forecast Discussion**

- Tuesday could have a few isolated light showers chances that carry over from MON effecting all stations. Rain chances end around the 11AM timeframe.
- Winds will be out of the SE at 10-15 MPH south of Morgan's point with winds 5-10 MPH to the north. ~10-11 AM winds will increase to 10-15 MPH for all stations. Around 5-7 PM winds will drop to 3-8 MPH. Gust will be 10-20 MPH until ~5-7 PM. Around the 7-9 PM timeframe winds will shift E.
- High temperatures will be low 70s inland and mid 60s for the boarding station.
  - Fog is not anticipated for Tuesday

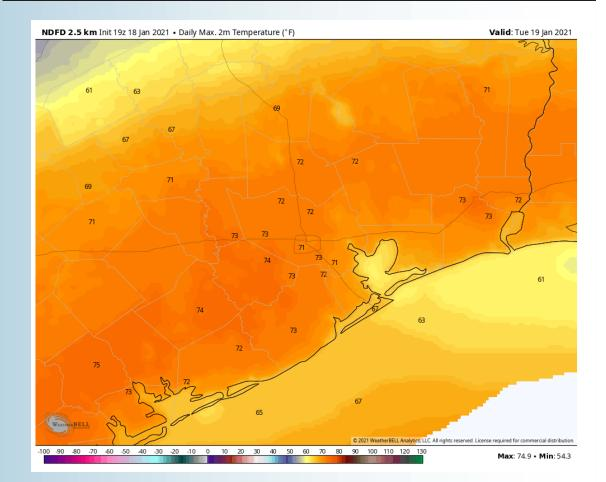
#### Sustained Winds (12 PM CT)



#### Simulated Radar Snapshot (6 AM CT)



#### **High Temperatures Tuesday**







#### **Short-Term Forecast Discussion**

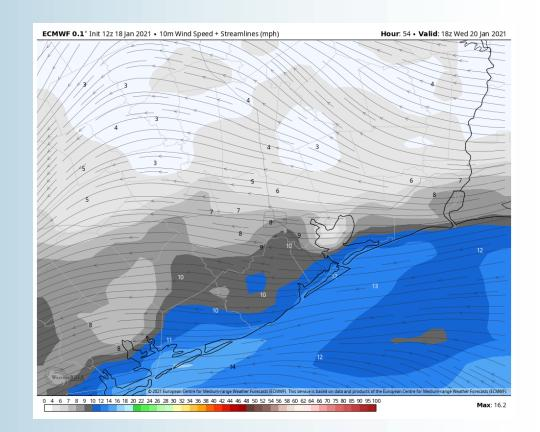
Wednesday's rain currently not anticipated to effect the stations.

Winds will be out of the E/NE with Morgan's point and points south will be at 10-15 MPH while points north will be at 5-10 MPH. Around the 10AM – 12PM winds will shift SE and winds will increase to 10-15 MPH for all stations. 8-10PM winds will shift S.

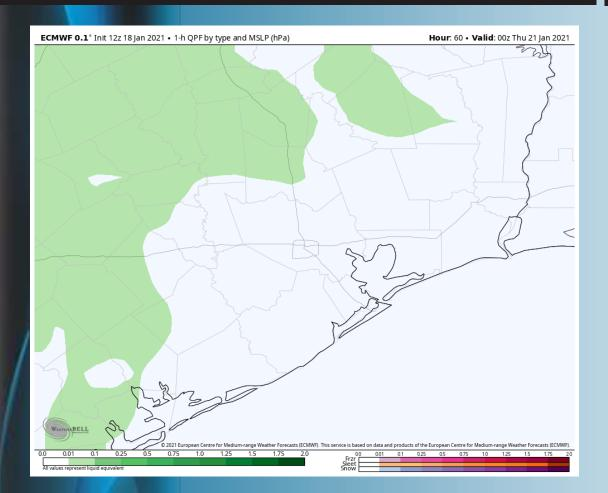
High temperature will be in the mid 60s

No fog is anticipated today

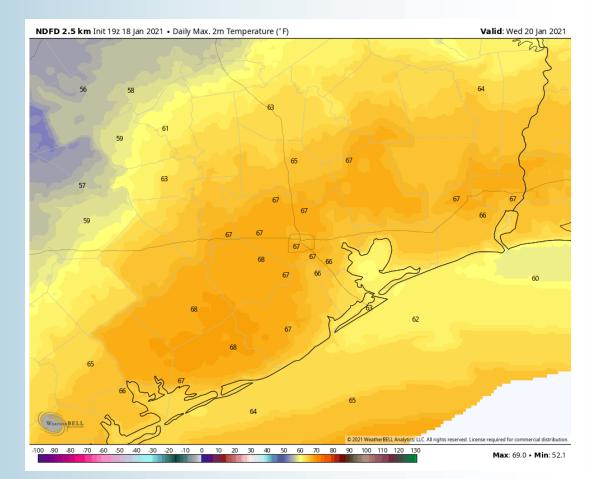
### Sustained Winds (12 PM CT)



#### Simulated Radar Snapshot (6 PM CT)



#### **High Temperatures Wednesday**



## Monday, January 18, 2021

#### Week 1 Forecast

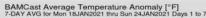
#### Long-Range Forecast Discussion

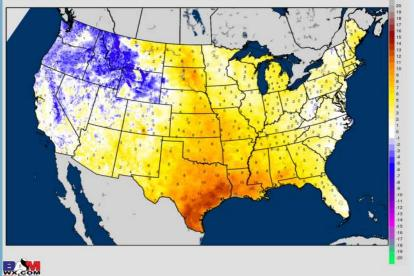
eather, Made, Simple

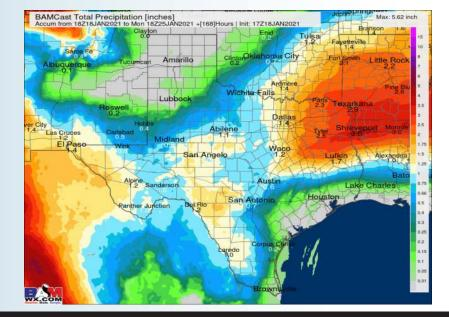
**Houston Pilots** 

Above normal temperatures in the wake of last weekend's low pressure system are anticipated for most of the week. Mostly dry conditions are anticipated this week with chances near the WED-THUR timeframe.

- Our latest favored week 2 guidance features the Houston area at above normal temps and below normal precipitation.
  - Our latest weeks <sup>3</sup>/<sub>4</sub> outlooks feature the Houston area with above normal temperatures and slightly below normal precipitation.

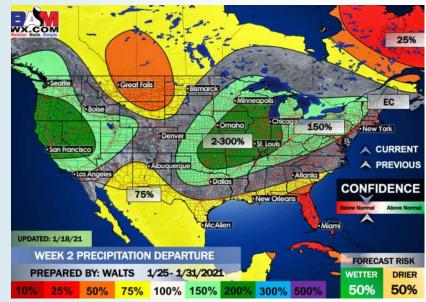






#### Week 2 Forecast





#### - X M/BN AN CURRENT PREVIOUS M/AN Dallas CONFIDENCE PDATED: 1/15/21 WEEK 3/4 GWHDD 1/29-2/11/2021 McAilen PREPARED BY: FORECAST RISK WEEK'S 3/4 TEMP OUTLOOK COOLER WARME E/BN M/BN BN EC AN M/AN E/AN 55% 45%

#### Weeks 3/4 Forecast

